12.3± Acres in Wayne County, MS



Property Profile

Reservoir Road Lot #2

AN A B B A B B A A

Location:

- Wayne County
- 4± Miles West of Waynesboro, MS
- 28± Miles East of Laurel`

Coordinates:

• 31.668966, -88.703397

Property Information:

- 12.3± Acres
- Pine Timber
- Hardwood Timber
- Small Pond

Property Information:

- Great Camping/Home Place
- Timber Investment
- Fishing

Tax Information:

Parcel 106-09-00001203: \$33.68 for 2022



DENNIS WEST | MANAGING BROKER
C: 601-248-4396 | dennis@smalltownproperties.com






TRESTON COCHRAN | LAND SPECIALIST C: 601-410-5702 | treston@smalltownproperties.com Welcome to this 12.3± acre property located approximately four miles west of Waynesboro in Wayne County, MS. This tract offers paved frontage on Reservoir Road, and convenient access to the 450 acre Maynor Creek Water Park which is just one half mile away and has unlimited fishing and outdoor recreation.


















TRESTON COCHRAN | LAND SPECIALIST C: 601-410-5702 | treston@smalltownproperties.com





The majority of the property is covered in pine timber, interspersed with scattered hardwoods, enabling an immediate return. If building a home or camp is on your mind, the location is ideal being roughly 28 miles to Laurel and within minutes to Waynesboro. A small pond is on the backside of the property that is shared with neighbor. To schedule a private showing, call Treston Cochran or Dennis West today!

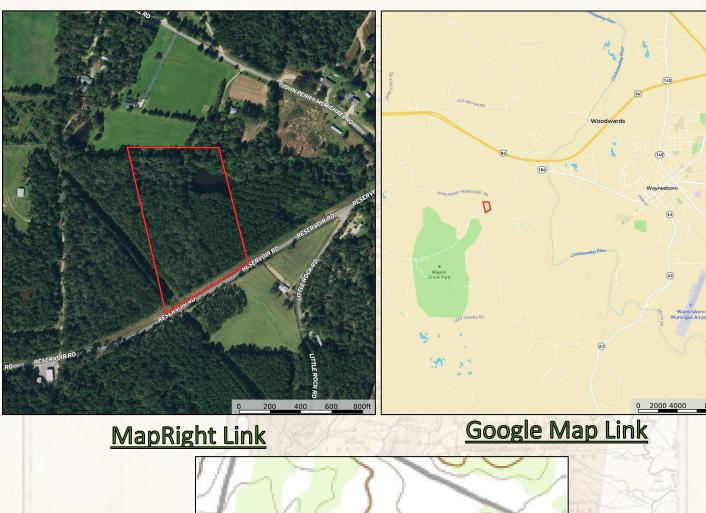


DENNIS WEST | MANAGING BROKER C: 601-248-4396 | dennis@smalltownproperties.com





TRESTON COCHRAN | LAND SPECIALIST C: 601-410-5702 | treston@smalltownproperties.com



DENNIS WEST | MANAGING BROKER C: 601-248-4396 | dennis@smalltownproperties.com

TRESTON COCHRAN | LAND SPECIALIST C: 601-410-5702 | treston@smalltownproperties.com