

# 45.9± ACRES WITH A MOBILE HOME PHILLIPS COUNTY, AR

\$297,500



# THE PHILLIPS 45.9

# PROPERTY PROFILE

#### **LOCATION:**

- 2273 Phillips 239
   Helena, AR 72342
- Phillips County
- 5± Miles N of Helena-West

#### **PROPERTY USE:**

- Residential
- Recreational
- Hunting & Fishing

#### TAX INFORMATION:

2023 - \$723.24

- Parcel #1: 001-07818-000
- Parcel #2: 001-07849-000

#### **COORDINATES:**

• 34.5683, -90.59328

#### **PROPERTY INFORMATION:**

- 45.9± Total Acres
- 6± Acre Open Pasture
- Shared 40± Acre Lake
- 2 Bed/3 Bath Mobile Home
- Tiny House
- 2 Sheds
- Timber
- Electricity, Private Well, Propane, and Septic Tank
- Deer, Duck, Turkey, and Fishing Opportunities



SMALLTOWN
HUNTING PROPERTIES
& REAL ESTATE

MICHAEL OSWALT, ALC | PRINCIPAL BROKER


C: 662-719-3967 | michael@smalltownproperties.com

 $\begin{array}{c|c} \textbf{BARRY HOLT} \mid \texttt{LAND SPECIALIST} \\ \textbf{C: 601-613-2288} \mid \textbf{barry@smalltownproperties.com} \end{array}$ 

# **WELCOME TO THE PHILLIPS 45.9**

WELCOME TO THE PHILLIPS 45.9, LOCATED IN THE MISSISSIPPI RIVER BOTTOM JUST NORTH OF HELENA, ARKANSAS. This 45.9± acre property features a mobile home, tiny house, shed, pasture area, timber, and a portion of a lake. It's typically pretty hard to find properties this size near the Mississippi River, especially one that offers deer, duck, turkey, and fishing opportunities.

As you arrive, you will notice the  $1,371\pm$  square foot mobile home sitting atop the hill along the west side of Phillips Road 239. The home offers two bedrooms, three bathrooms, a sizable kitchen/dining/living room area, carport, and a huge screened in porch – all overlooking the pasture area of the property. You will also find a  $405.38\pm$  square foot "tiny house" that, with a little work, would make a great place for your guests, kids, or grandkids. The camp area has two sheds for all of your storage needs – one is equipped with a walk-in cooler.





## MORE ABOUT THE PHILLIPS 45.9

As you leave the camp area, you will drive alongside the 6± acre open pasture (great for wildlife plots). The utilities include electricity, a private well, propane, and a septic tank. Next, the timbered area makes up the majority of the property and will be great for bowhunting, turkey hunting, and bedding for the deer. The eastern boundary of the property ends at Brushy Lake, a 40 acre lake that is shared by six land owners. You will enjoy a private boat ramp and great fishing and duck hunting opportunities.

This 45.9± acre recreational property packs a punch for its size. As with the majority of properties in the Mississippi River Bottom, most of this tract, minus the camp area on the hill, is located within the FEMA flood zone.

If you have been searching for an affordable property in the Mississippi River Bottom, give Michael Oswalt or Barry Holt a call today for your private tour of the Phillips 45.9.
























SMALLTOWN
HUNTING PROPERTIES
& REAL ESTATE\*

MICHAEL OSWALT, ALC | PRINCIPAL BROKER
C: 662-719-3967 | michael@smalltownproperties.com

BARRY HOLT | LAND SPECIALIST
C: 601-613-2288 | barry@smalltownproperties.com





















SMALLTOWN
HUNTING PROPERTIES
& REAL ESTATE\*

MICHAEL OSWALT, ALC | PRINCIPAL BROKER C: 662-719-3967 | michael@smalltownproperties.com

formation is believed to be accurate but not guaranteed

BARRY HOLT | LAND SPECIALIST
C: 601-613-2288 | barry@smalltownproperties.com

#### 45.9± ACRES WITH A MOBILE HOME PH

#### PHILLIPS COUNTY, ARKANSAS























MICHAEL OSWALT, ALC | PRINCIPAL BROKER
C: 662-719-3967 | michael@smalltownproperties.com

formation is believed to be accurate but not guarante





SOIL CODE	SOIL DESCRIPTION	ACRES	%	CPI	NCCPI	CAP
Cn	Commerce soils, frequently flooded	19.69	43.48	0	68	4w
W	Water	11.63	25.68	0	-	
Nf	Newellton soils, frequently flooded	11.1	24.51	0	64	4w
NaE	Natchez silt loam, 20 to 40 percent slopes	2.87	6.34	0	20	7e
TOTALS		45.29( *)	100%		46.53	4.26



MICHAEL OSWALT, ALC | PRINCIPAL BROKER
C: 662-719-3967 | michael@smalltownproperties.com

BARRY HOLT | LAND SPECIALIST C: 601-613-2288 | barry@smalltownproperties.com









Directions From the Intersection of Franklin Street and Holly Street in Helena-West, AR: Travel north on Holly Street toward Jefferson Street for 0.7 miles. Continue onto Sterling Road and travel for 1.1 miles. Continue onto Big Spring Road/Phillips Road 239 and travel 3.2 miles. The property is located on both sides of Phillips Road 239.

## LINK TO GOOGLE MAP DIRECTIONS



MICHAEL OSWALT, ALC | PRINCIPAL BROKER
C: 662-719-3967 | michael@smalltownproperties.com

mation is believed to be accurate but not guarantee.

