
110± ACRES ON POLK ROAD 639 POLK COUNTY, AR

\$418,000



OFFICE (479) 588-1034

110± ACRES ON POLK ROAD 639

PROPERTY PROFILE

LOCATION:

- Polk Road 639
 Vandervoort, AR 71972
- Polk County
- Minutes to the Ouachita National Forest
- 4± Miles E of Cossatot State Park, Brushy Creek Rec Area
- 10± Miles W of Shady Lake
- 16± Miles S of the Wolfpen Gap South Trailhead
- 27± Miles NE of Lake Greeson

COORDINATES:

• 34.36095, -94.17028

PROPERTY USE:

- Hunting
- Recreation
- Timberland
- Investment
- Potential Cabin/Camp Site

PROPERTY INFORMATION:

- 110± Acres
- 0.3± Miles of Baker Creek Frontage
- 10± Year Old Pine Plantation
- Gas Line



• Parcel 0000-05656-0000: \$130





SMALLTOWN

HUNTING PROPERTIES & REAL ESTATE[™]

LUKE ALSTON, ALC

EXECUTIVE BROKES

C: 479-234-1376 O: 479-588-1034

lukealston@smalltownproperties.com

5607 Highway 71 South - Cove, AR 71937

smalltownproperties.com


Information is believed to be accurate but not guaranteed

WELCOME TO 110 ± ACRES ON POLK ROAD 639

WELCOME TO A SECLUDED PIECE OF PRIME LAND THAT OFFERS HUNTING AND RECREATIONAL OPPORTUNITIES ALONG WITH A FUTURE TIMBER HARVEST.

Situated in Vandervoort, Arkansas, this $110\pm$ acre Polk County tract is in an area known to have a large deer population and is completely surrounded by private timber company land.

Two points that make this place very special are the Baker Creek frontage and the pipeline. The southern boundary of this tract is Baker Creek, which offers $0.3\pm$ miles of splashing fun. The creek runs into the Cossatot River a few miles south of this location and is known for its crystal-clear waters. "The Pipeline" runs the width of the property, offering unobstructed shooting lanes, and has always been a draw for local hunters to utilize in the fall. This property plays much bigger than it is due to the layout and the access road allowing multiple hunters to take advantage of the land.




MORE ABOUT 110 ± ACRES ON POLK ROAD 639

The property is ready for an off-grid cabin or hunting camp, but established vacation rentals are nearby that can be reserved. Ouachita National Forest is a few minutes north if you wish to explore the opportunities beyond the boundaries of this property. The pine timber was planted 10 years ago, so you will have the benefit of several future harvests to put money back in your pocket with this investment.

If owning a piece of land with a world of uses for decades to come is on your radar, give this fine tract a look!

Call Luke Alston today to schedule your personal tour.



5607 Highway 71 South - Cove, AR 71937







SMALLTOWN HUNTING PROPERTIES & REAL ESTATE⁵⁰


LUKE ALSTON, ALC EXECUTIVE BROKER

C: 479-234-1376

O: 479-588-1034 lukealston@smalltownproperties.com

5607 Highway 71 South - Cove, AR 71937















SMALLTOWN HUNTING PROPERTIES & REAL ESTATE^M

LUKE ALSTON, ALC EXECUTIVE BROKER

C: 479-234-1376

O: 479-588-1034 lukealston@smalltownproperties.com

5607 Highway 71 South - Cove, AR 7<u>1937</u>







SMALLTOWN HUNTING PROPERTIES & REAL ESTATESM

LUKE ALSTON, ALC EXECUTIVE BROKER

C: 479-234-1376

O: 479-588-1034

lukealston@smalltownproperties.com

5607 Highway 71 South - Cove, AR 71937





Directions From Cove, AR: Travel 4.5 miles south on Hwy 71. Turn left on Hwy 246 E and continue 13 miles. Turn right onto Polk Road 639 and in 0.5 miles you will arrive at the destination.

LINK TO GOOGLE MAP DIRECTIONS



SMALLTOWN

HUNTING PROPERTIES & REAL ESTATESM

LUKE ALSTON, ALC

EXECUTIVE BROKER

C: 479-234-1376

O: 479-588-1034 lukealston@smalltownproperties.com

5607 Highway 71 South - Cove, AR 71937

smalltownproperties.com

Information is believed to be accurate but not guaranteed.